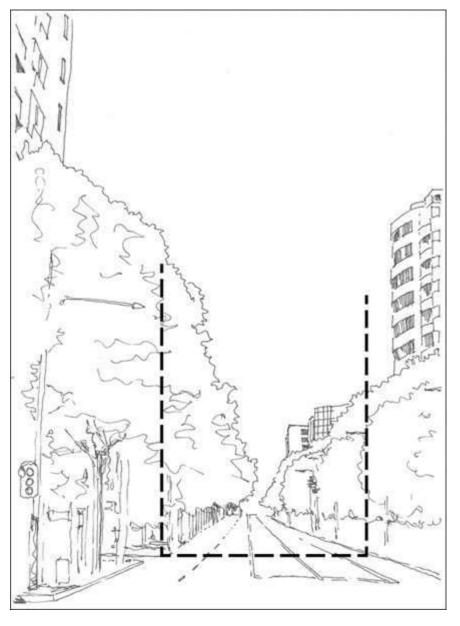
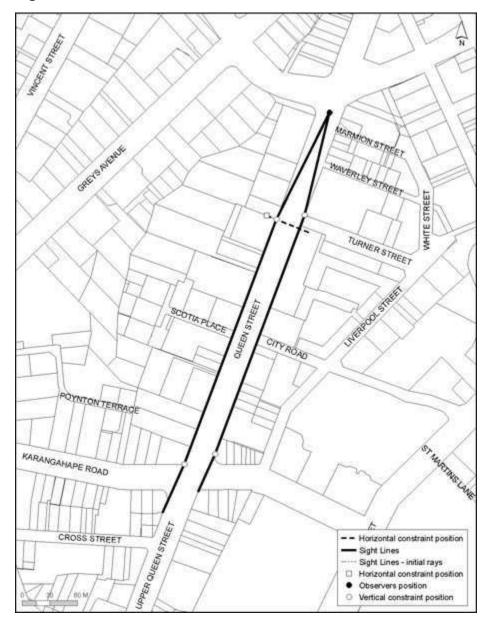
## Appendix 9 Business – City Centre Zone sight lines

## Figure 1: Sight line 01








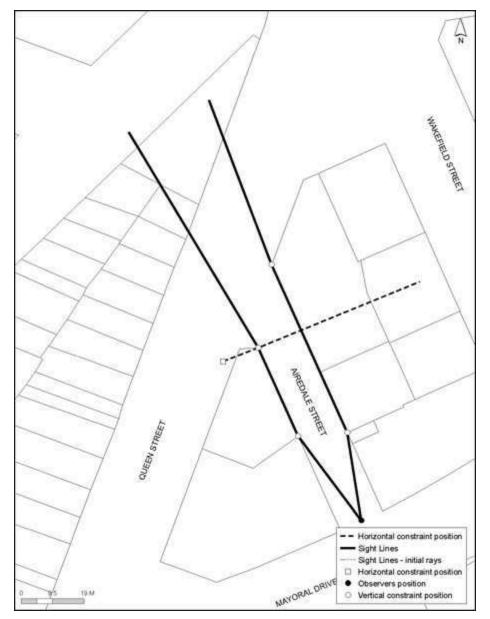


## Figure 2: Sight line 02



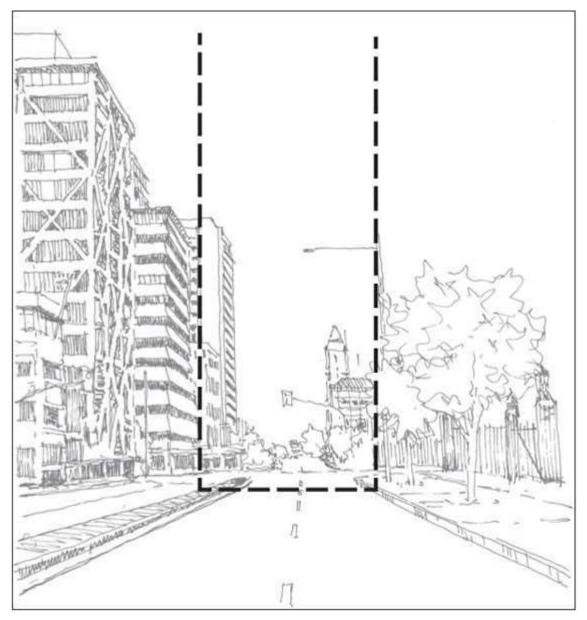




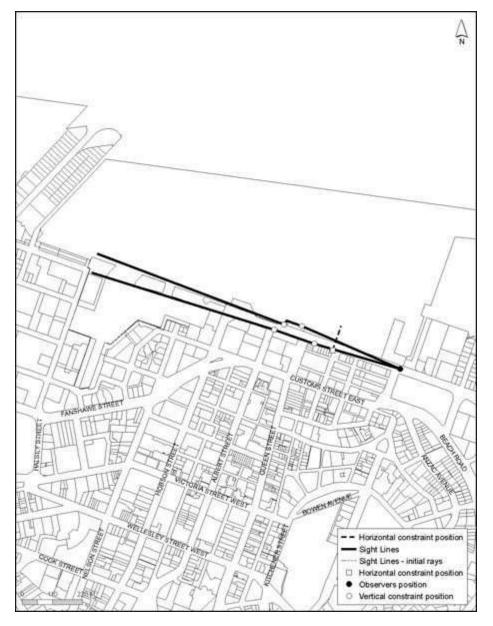










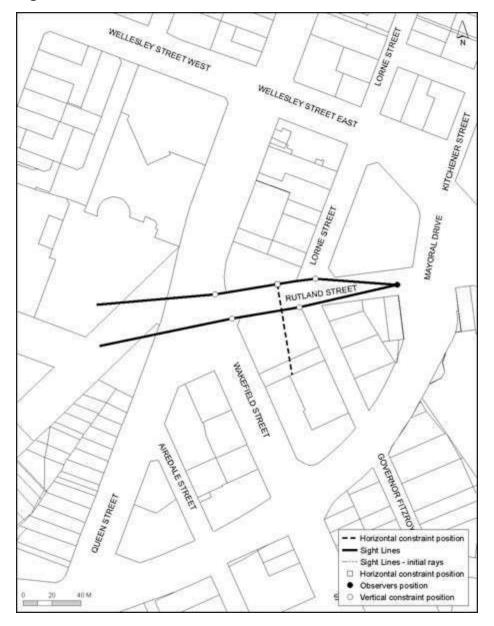


## Figure 4: Sight line 04

Figure 4a




## Figure 4b

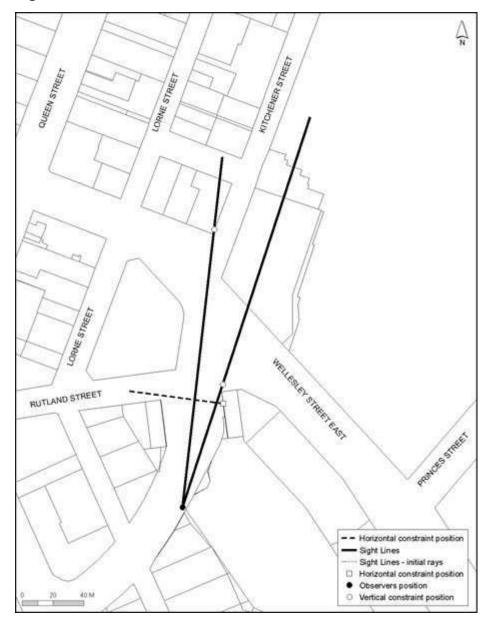


## Figure 5: Sight line 05

## Figure 5a




## Figure 5b



## Figure 6: Sight line 06





## Figure 6b

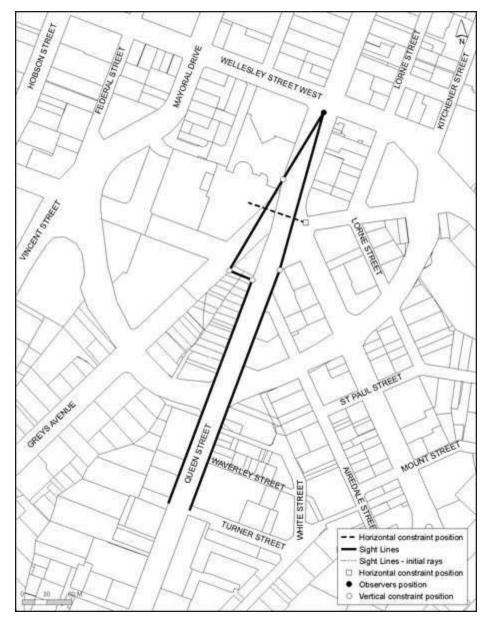

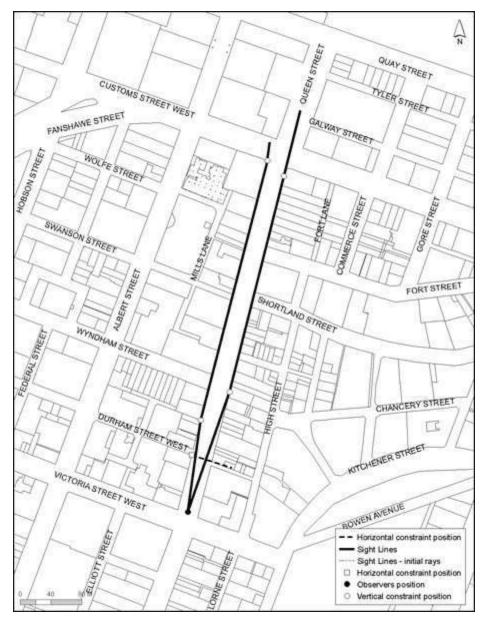


Figure 7: Sight line 07








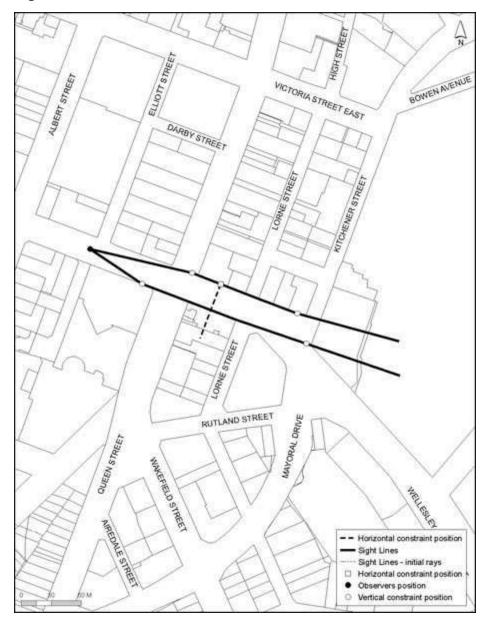


## Figure 8: Sight line 08





## Figure 8b



## Figure 9: Sight line 09





## Figure 9b

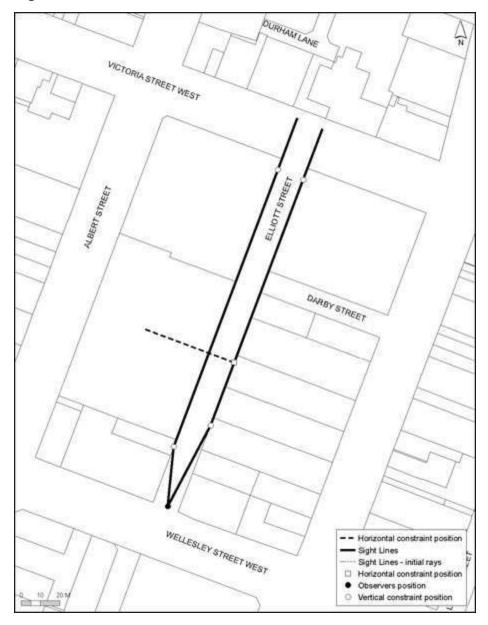



Figure 10: Sight line 10






#### FORT STREET ANY. N SHORTLAND STREET WYNOHAM STREET STREET FIELDS LANE STREE D'CONNEL! DURHANTERAKE FEDERAL STREET CHANCERY STREET DURRAN STREET WEST HOW COURTHOUSEL Unite BOWEN AVENUE STREET ALBERTS DARBY STREET KITCHENER STREET LORNE STREET STREET ELLOTT AND LESS & STREET USS STRE - - Horizontal constraint position ORNE Sight Lines Sight Lines - initial rays Horizontal constraint position . Observers position RUTLAND STREET 0 Vertical constraint position 00.5

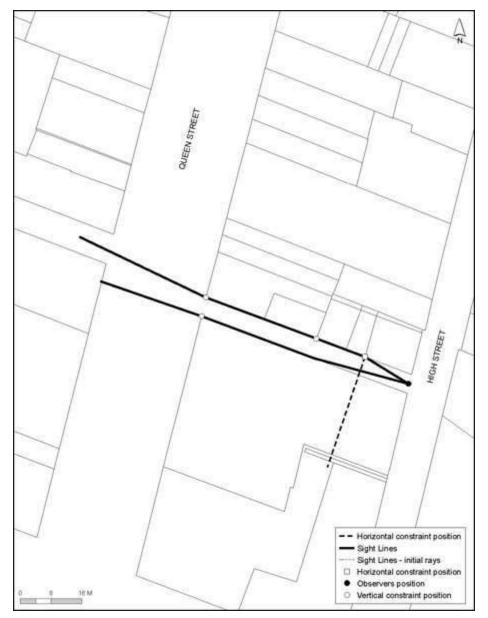
### Figure 10b

## Figure 11: Sight line 11

## Figure 11a

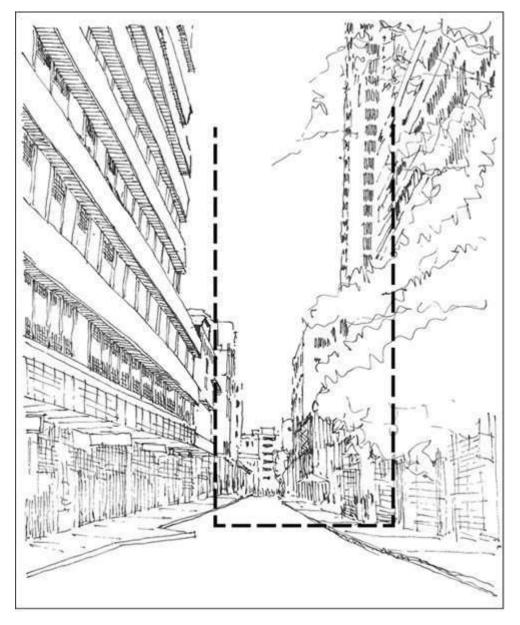




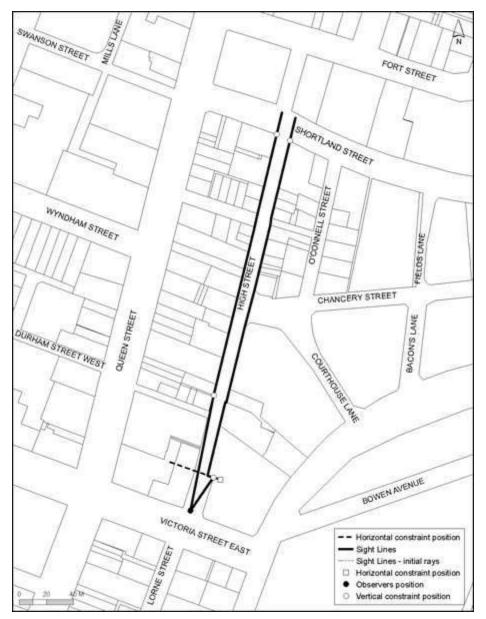


## Figure 12: Sight line 12

Figure 12a





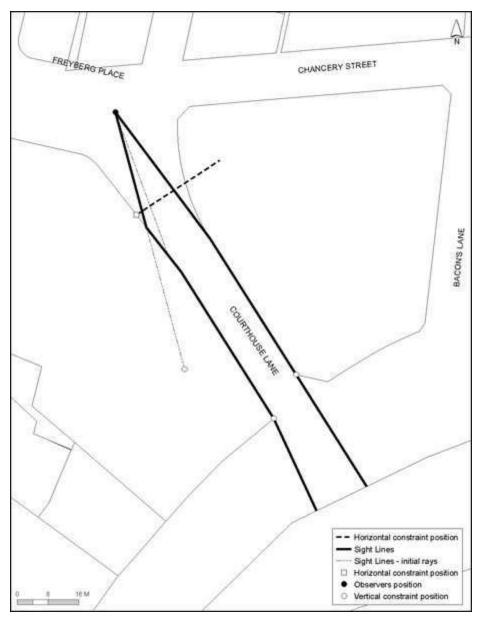


## Figure 13: Sight line 13







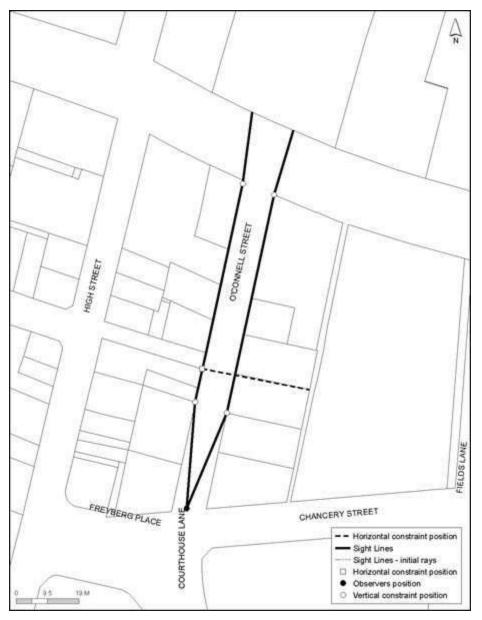











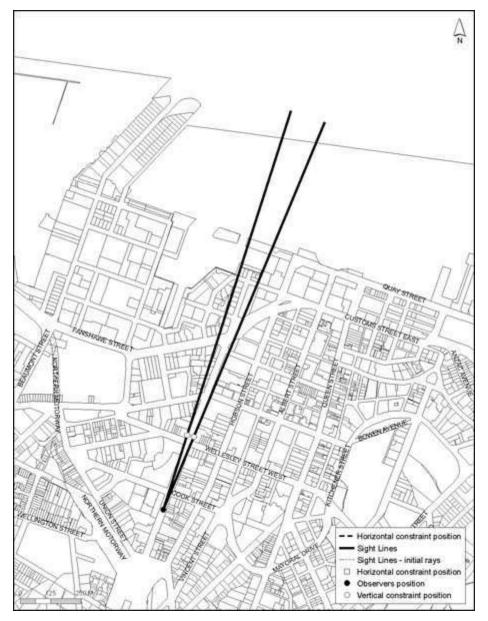













## Figure 16: Sight line 16

Figure 16a





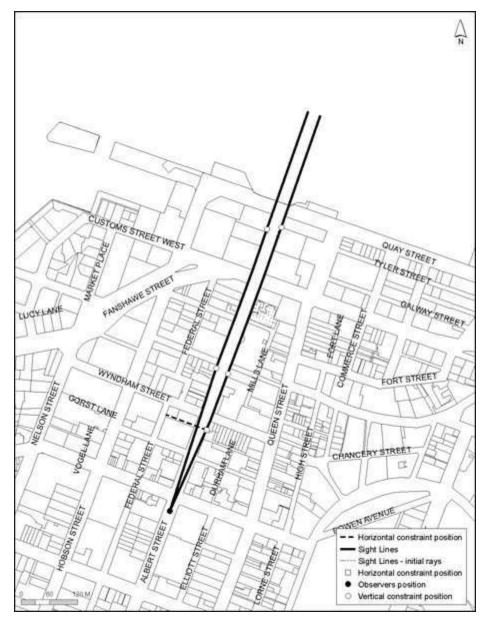
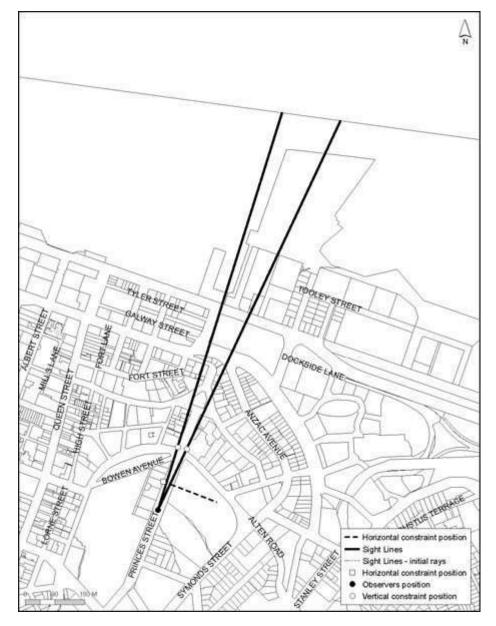



Figure 17: Sight line 17



## Figure 18: Sight line 18







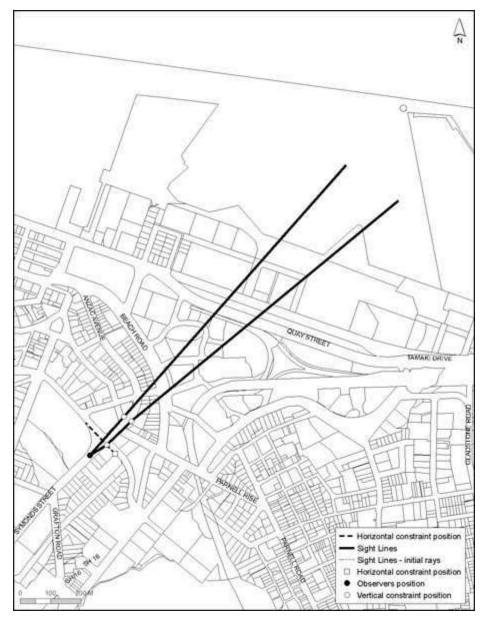

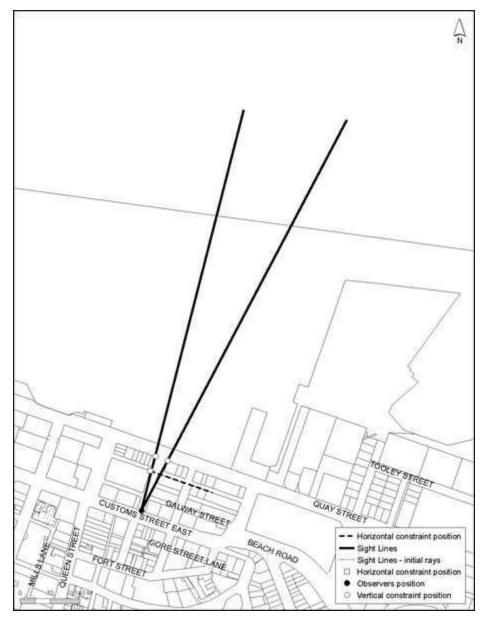




Figure 19a

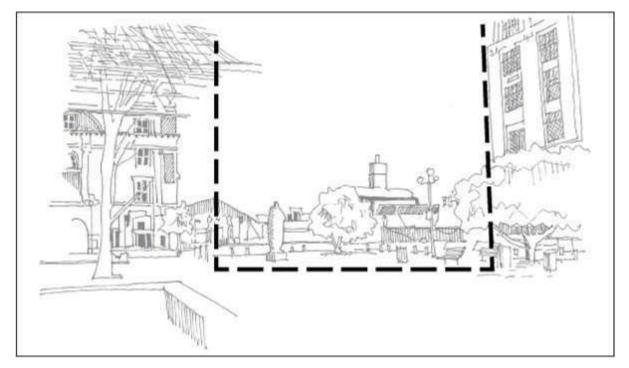




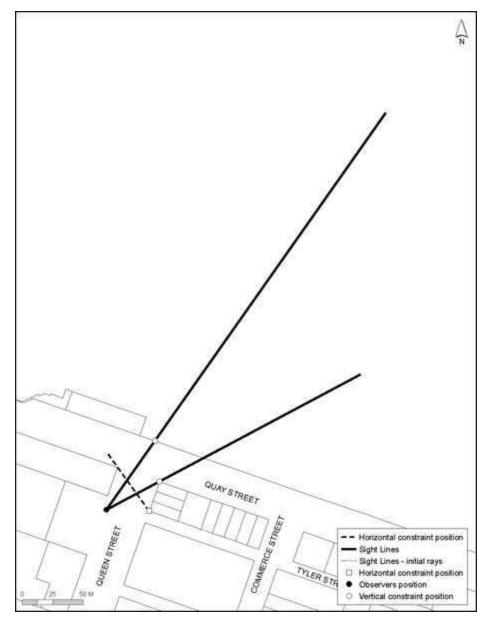


## Figure 20: Sight line 20

## Figure 20a







## Figure 21: Sight line 21

# Figure 21a





